# Port Everglades: Making The "Last Mile" Count

#### AAPA Annual Convention November 3, 2015



# **Port Everglades Overview**

#### **Enterprise Fund of Broward County Government**

- Operations are supported 100% by user fees; no local taxpayer dollars
- \$153 million operating revenue in FY 2014

#### Landlord Port

- We DO develop and lease land + facilities
- We DO NOT operate terminals or handle cargo

#### Diverse revenue stream, with the ability to grow in the future

- Cruise = 42%
  Cargo = 21%
- Petroleum = 19%
  - Other = 18%



# **Port Everglades by the Numbers**

### #1 Seaport in Florida by Revenue

\$153 million (FY2014)

### #1 Container Port in Florida

- 1,860 ship calls
- 1 million TEUs (FY2014)

### #1 Seaport for Exports in Florida

\$13.63 billion (CY2014)

#### #1 Refrigerated Cargo Port in Florida

125,272 TEUs (FY2014)



### #2 Multi-Day Cruise Port in the World

- 877 ship calls
- 4 million passengers (FY2014)

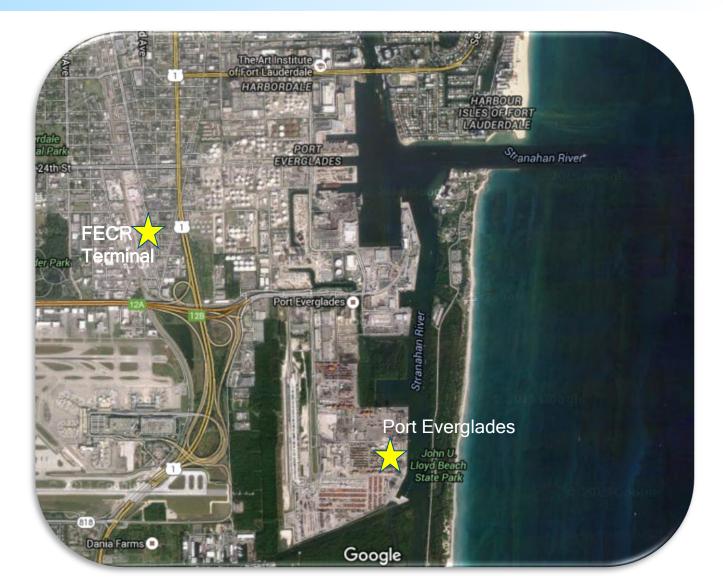
#### #2 Petroleum Port in Florida

- 591 ship calls
- 112 million barrels (FY2014)

#### #3 Foreign-Trade Zone in the U.S.

\$9.4 billion total activity (CY 2014)

## **Intermodal Container Transfer Facility**




# **Intermodal Container Transfer Facility**

- 43.4-acre near-dock facility operated by FECR
- Transfer international containers between ship & rail
- Handle domestic containers originating in/destined for the South Florida market
- Cargo can reach 70% of U.S. population within four days
   Opened July 2014



## **Eller Drive Overpass**



## **Eller Drive Overpass**



- Extends and elevates
  I-595/Eller Drive over ICTF
  rail tracks
- Prevent traffic congestion and train/truck delays

#### Opened December 2014





## **McIntosh Loop Road**



## **McIntosh Loop Road**



- Safer, more efficient
- \$7 million, partially
  funded by a Florida
  Department of
  Transportation grant
- Opened March 2014



## Seaport & Convention Center Security Improvement Project

- Carves out Convention Center from secure area
- Moving security checkpoint at Eisenhower Blvd. to the south
- Substantially completed November 2015



# **Cruise Terminal 4 Renovation**



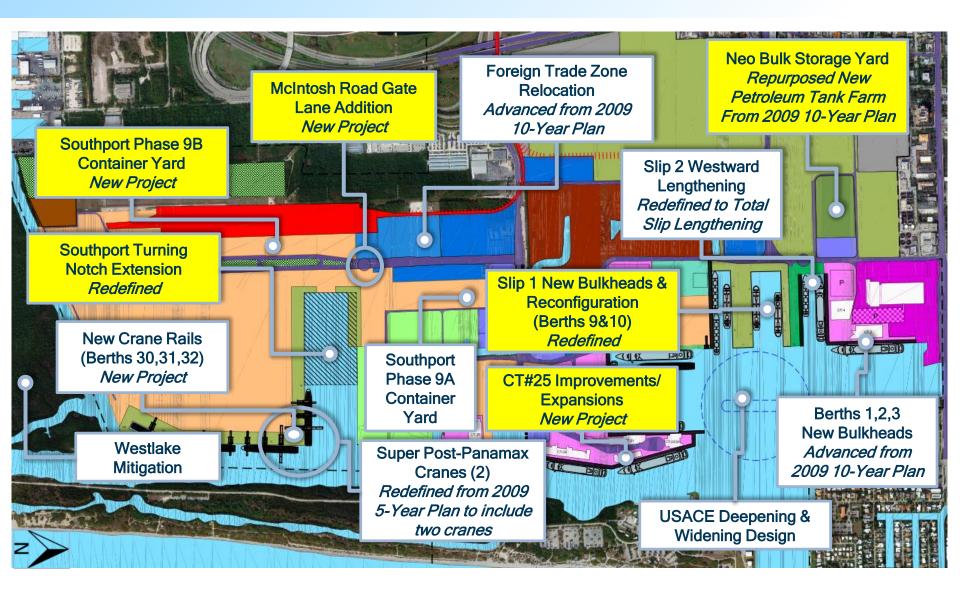


- Simultaneous check-in & debark processing
- 50,000 sq. ft. of baggage area
- 172 surface parking spaces
- 2 new loading bridge
- Covered loading areas
- New escalators & elevators
- High-efficiency air conditioning, lighting & acoustics
- LEED Certified
- Artwork by renowned glass artist Dale Chihuly was created to enhance passenger experience

## **On The Horizon**

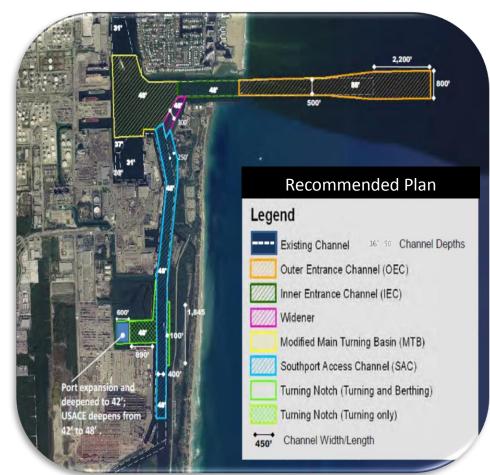


### 5-Year Master Plan Projects (2015-2019)



## Deeper (48 feet+1+1) and Wider Channels

U.S. Army Corps of Engineers/Port Everglades



- 42 feet to 48 feet (+2 foot overdredge allowance)
- Outer Entrance Channel from 45-foot depth over a 500-foot channel width to 55-foot depth by 800 feet width
- Widening Southport Access Channel "knuckle" for straighter channel to allow cargo ships to pass cruise ships




# **Southport Turning Notch Extension**

Adding up to 5 new cargo berths, super post-Panamax cranes



## Mangrove Enhancement "Trending Towards Success"



- Critical component of Southport Turning Notch Extension
- Replaced 8.7 acres of existing mangroves with 16.5 acres
  - Approximately 70,000 have been planted and are "Trending Towards Success."

## **Container Cranes**



### **New Cranes**

### **Existing Crane Upgrade**

- Capacity upgrade
- New AC drives

### Wharf Upgrade (Landside)

# **Slip 2 Extension**

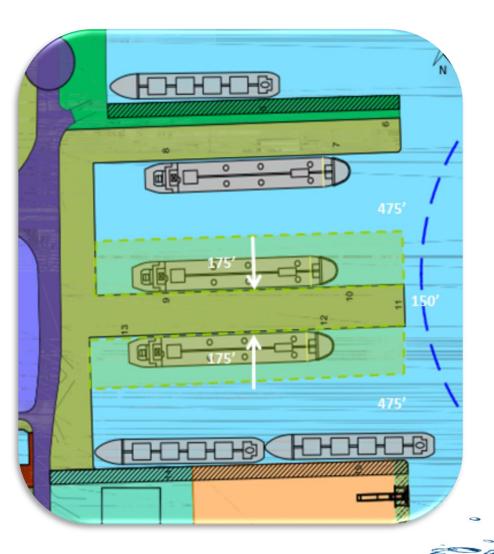




Designed to accommodate today's larger cruise ships



# **Slip 1 Expansion**



Petroleum: Slip 1 Expansion includes new bulkheads and reconfiguration of Berths 9 and 10 to widen by 175 ft.

# **Stay Connected with Port Everglades**

### **Website** porteverglades.net eMail PortEverglades@broward.org





@PortEverglades



@PortEvergladesFL



